Tue Aug 1, 2023

Full Length (10 AM-10 AM (+1))

All Classes (Lights, Single-Unit Trucks, Articulated Trucks, Buses,

Bicycles on Road)

All Channels

ID: 1095612, Location: 41.655022, -87.559296

Leg		North		South		
Direction		Southbound		Northbound		
Time		T	Арр	T	Арр	Int
202	3-08-01 10:00AM	443	443	400	400	843
	11:00AM	530	530	429	429	959
	12:00PM	487	487	480	480	967
	1:00PM	431	431	438	438	869
	2:00PM	448	448	417	417	865
	3:00PM	594	594	516	516	1110
	4:00PM	909	909	618	618	1527
	5:00PM	616	616	828	828	1444
	6:00PM	451	451	427	427	878
	7:00PM	352	352	353	353	705
	8:00PM	288	288	315	315	603
	9:00PM	204	204	236	236	440
	10:00PM	159	159	178	178	337
	11:00PM	180	180	137	137	317
202	3-08-02 12:00AM	125	125	114	114	239
	1:00AM	108	108	84	84	192
	2:00AM	87	87	66	66	153
	3:00AM	96	96	66	66	162
	4:00AM	264	264	142	142	406
	5:00AM	314	314	667	667	981
	6:00AM	274	274	392	392	666
	7:00AM	326	326	377	377	703
	8:00AM	311	311	354	354	665
	9:00AM	317	317	295	295	612
	Total	8314	8314	8329	8329	16643
	% Approach	100%	-	100%	-	
	% Total	50.0%	50.0%	50.0%	50.0%	-
	Lights	7480	7480	7545	7545	15025
	% Lights	90.0%	90.0%	90.6%	90.6%	90.3%
	ingle-Unit Trucks	306	306	285	285	591
	ingle-Unit Trucks	3.7%	3.7%	3.4%	3.4%	3.6%
A	articulated Trucks	510	510	476	476	986
% A	articulated Trucks	6.1%	6.1%	5.7%	5.7%	5.9%
	Buses	15	15	21	21	36
	% Buses	0.2%	0.2%	0.3%	0.3%	0.2%
	Bicycles on Road	3	3	2	2	5
%	Bicycles on Road	0%	0%	0%	0%	0%
*T: Thru						

<sup>\*</sup>T: Thru

Tue Aug 1, 2023


Full Length (10 AM-10 AM (+1))

All Classes (Lights, Single-Unit Trucks, Articulated Trucks, Buses,


Bicycles on Road)

All Channels

ID: 1095612, Location: 41.655022, -87.559296



Provided by: Fish Transportation Group Inc.



Out: 8314 In: 8329 Total: 16643 S

Tue Aug 1, 2023

Midday Peak (Aug 01 2023 11:15AM - 12:15 PM)

All Classes (Lights, Single-Unit Trucks, Articulated Trucks, Buses,

Bicycles on Road)

All Channels

ID: 1095612, Location: 41.655022, -87.559296

Leg	North		South		
Direction	Southbound		Northbound		
Time	T	Арр	T	Арр	Int
2023-08-01 11:15AN	1 134	134	96	96	230
11:30AN	151	151	114	114	265
11:45AN	139	139	111	111	250
12:00PM	1 127	127	141	141	268
Tota	<b>l</b> 551	551	462	462	1013
% Approac	h 100%	-	100%	-	-
% Tota	l 54.4%	54.4%	45.6%	45.6%	-
PH	F 0.911	0.911	0.819	0.819	0.944
Light	s 487	487	435	435	922
% Light	88.4%	88.4%	94.2%	94.2%	91.0%
Single-Unit Truck		22	9	9	31
% Single-Unit Trucks	4.0%	4.0%	1.9%	1.9%	3.1%
Articulated Truck	<b>s</b> 40	40	18	18	58
% Articulated Truck	7.3%	7.3%	3.9%	3.9%	5.7%
Buse	s 1	1	0	0	1
% Buse	s 0.2%	0.2%	0%	0%	0.1%
Bicycles on Road	<b>i</b> 1	1	0	0	1
% Bicycles on Road	0.2%	0.2%	0%	0%	0.1%

<sup>\*</sup>T: Thru

Tue Aug 1, 2023 Midday Peak (Aug 01 2023 11:15AM - 12:15 PM) All Classes (Lights, Single-Unit Trucks, Articulated Trucks, Buses, Bicycles on Road) All Channels

ID: 1095612, Location: 41.655022, -87.559296

N Total: 1013 In: 551 Out: 462



Out: 551 In: 462 Total: 1013 S

Tue Aug 1, 2023

PM Peak (Aug 01 2023 4:30PM - 5:30 PM) - Overall Peak Hour

All Classes (Lights, Single-Unit Trucks, Articulated Trucks, Buses,

Bicycles on Road)

All Channels

ID: 1095612, Location: 41.655022, -87.559296

o a contract of the contract o	North		South		
Direction	Southbound		Northbound		
Time	T	Арр	T	Арр	Int
2023-08-01 4:30PM	273	273	153	153	426
4:45PM	257	257	183	183	440
5:00PM	186	186	207	207	393
5:15PM	148	148	212	212	360
Total	864	864	755	755	1619
% Approach	100%	-	100%	-	-
% Total	53.4%	53.4%	46.6%	46.6%	-
PHF	0.791	0.791	0.890	0.890	0.920
Lights	840	840	736	736	1576
% Lights	97.2%	97.2%	97.5%	97.5%	97.3%
Single-Unit Trucks	9	9	9	9	18
% Single-Unit Trucks	1.0%	1.0%	1.2%	1.2%	1.1%
Articulated Trucks	15	15	9	9	24
% Articulated Trucks	1.7%	1.7%	1.2%	1.2%	1.5%
Buses	0	0	1	1	1
% Buses	0%	0%	0.1%	0.1%	0.1%
Bicycles on Road	0	0	0	0	0
% Bicycles on Road	0%	0%	0%	0%	0%

<sup>\*</sup>T: Thru

Tue Aug 1, 2023

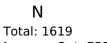
PM Peak (Aug 01 2023 4:30PM - 5:30 PM) - Overall Peak Hour

All Classes (Lights, Single-Unit Trucks, Articulated Trucks, Buses,

Bicycles on Road)

All Channels

ID: 1095612, Location: 41.655022, -87.559296




Provided by: Fish Transportation Group Inc.

1950 N Washington Street, Suite 211,

Naperville, IL, 60563, US

In: 864 Out: 755

864



Out: 864 In: 755 Total: 1619 S

Wed Aug 2, 2023

AM Peak (Aug 02 2023 5:15AM - 6:15 AM)

All Classes (Lights, Single-Unit Trucks, Articulated Trucks, Buses,

Bicycles on Road)

All Channels

ID: 1095612, Location: 41.655022, -87.559296

Leg	North		South		
Direction	Southbound		Northbound		
Time	Т	Арр	T	Арр	Int
2023-08-02 5:15AM	94	94	126	126	220
5:30AM	69	69	253	253	322
5:45AM	92	92	191	191	283
6:00AM	66	66	94	94	160
Total	321	321	664	664	985
% Approach	100%	-	100%	-	-
% Total	32.6%	32.6%	67.4%	67.4%	-
PHF	0.854	0.854	0.656	0.656	0.765
Lights	284	284	628	628	912
% Lights	88.5%	88.5%	94.6%	94.6%	92.6%
Single-Unit Trucks	19	19	11	11	30
% Single-Unit Trucks	5.9%	5.9%	1.7%	1.7%	3.0%
Articulated Trucks	17	17	24	24	41
% Articulated Trucks	5.3%	5.3%	3.6%	3.6%	4.2%
Buses	1	1	1	1	2
% Buses	0.3%	0.3%	0.2%	0.2%	0.2%
Bicycles on Road	0	0	0	0	0
% Bicycles on Road	0%	0%	0%	0%	0%

<sup>\*</sup>T: Thru

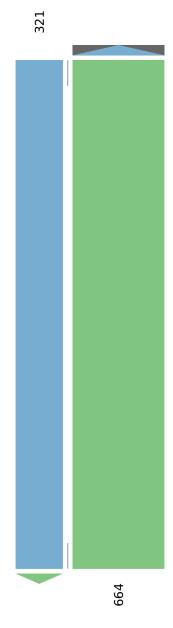
Wed Aug 2, 2023 AM Peak (Aug 02 2023 5:15AM - 6:15 AM) All Classes (Lights, Single-Unit Trucks, Articulated Trucks, Buses, Bicycles on Road) All Channels

ID: 1095612, Location: 41.655022, -87.559296

N Total: 985 In: 321 Out: 664 Provided by: Fish Transportation Group Inc.

1950 N Washington Street, Suite 211,

Naperville, IL, 60563, US



Out: 321 In: 664 Total: 985